MALDIVES LAND AND SURVEY AUTHORITY

MINISTRY OF HOUSING AND INFRASTRUCTURE

Office (PABX): +(960) 3004300, Fax: +(960) 3004254

Email: survey@housing.gov.mv Web: www. surveyofmaldives.gov.mv,

Ameenee Magu, Maafannu, Male', 20392, Maldives.



CONTROL POINT DETAILS	Station Number PSM 0063	
Coordinate Information		
Geodetic	Grid	
WGS 84	UTM Zone 43	
Lat: 002° 21' 23.14"	E: 316868.9364	
Long: 073° 21' 11.13"	N: 260565.8192	
Ellp Height:	Orth Height: 0.820	

Island Name : Th. Madifushi Date: 26-Dec-2013


Monument description & method of survey:

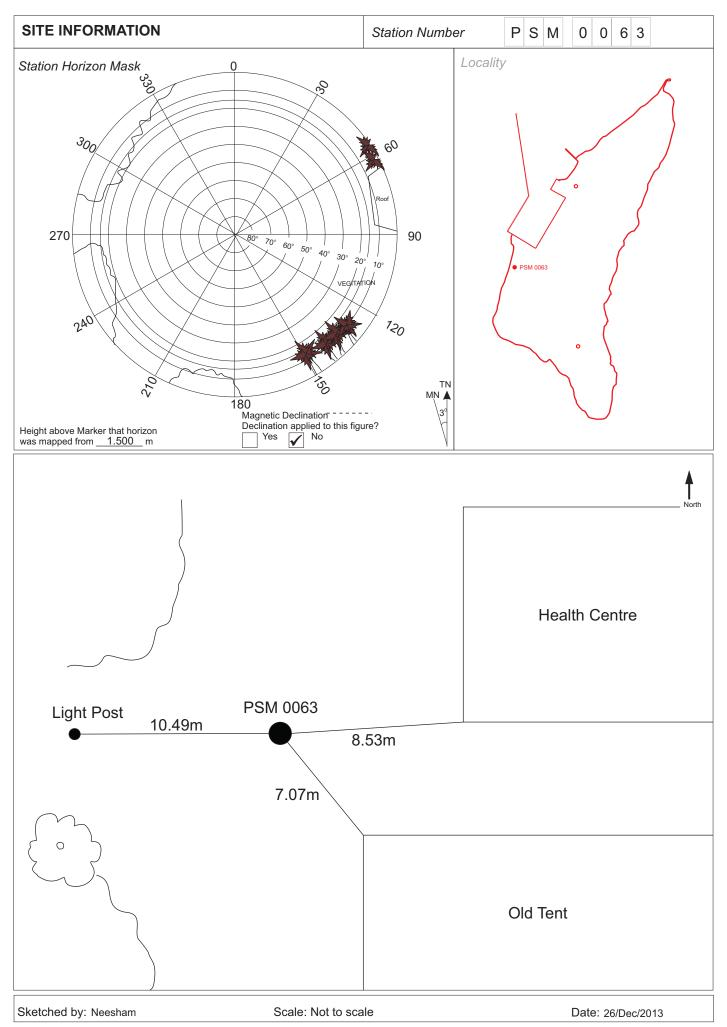
- Concrete casted insitu to a 1ft pvc pipe length 1m buried with 8" above ground, 1.5m s/s rod driven to ground as the centre mark. Monument labelled with s/s plate stating the point ID.
- GNSS Static Survey post Processing.

General site condition & access:

- Near Health Center plot corner and near beach side west of the harbour

Owner: Th. Madifushi Council





MALDIVES LAND AND SURVEY AUTHORITY

MINISTRY OF HOUSING AND INFRASTRUCTURE

Office (PABX): +(960) 3004300, Fax: +(960) 3004254

Email: survey@housing.gov.mv Web: www. surveyofmaldives.gov.mv,

Ameenee Magu, Maafannu, Male', 20392, Maldives.



CONTROL POINT DETAILS	Station Number PSM 0064
Coordinate Information	
Geodetic	Grid
WGS 84	UTM Zone 43
Lat: 002° 21' 30.26"	E: 317034.1778
Long: 073° 21' 16.47"	N: 260784.2278
Ellp Height:	Orth Height: 0.743

Island Name : Th. Madifushi Date: 26-Dec-2013

Monument description & method of survey:

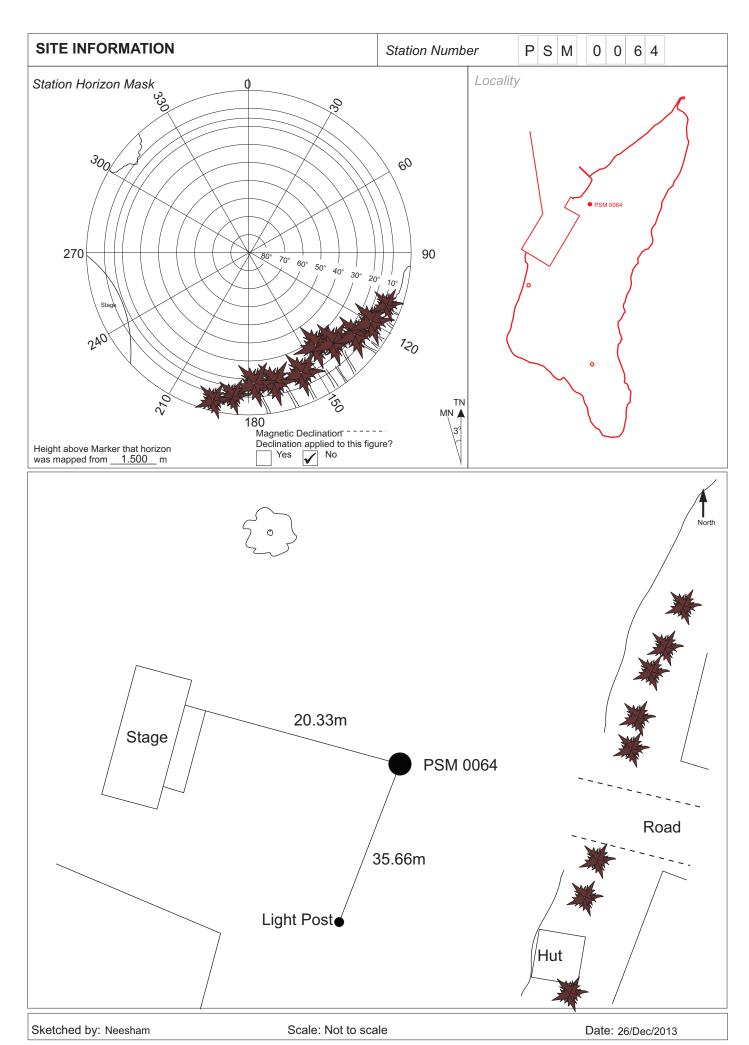
- Concrete casted insitu to a 1ft pvc pipe length 1m buried with 8" above ground, 1.5m s/s rod driven to ground as the centre mark. Monument labelled with s/s plate stating the point ID.
- GNSS Static Survey post Processing.

General site condition & access:

- Located near stage area, North side of Harbour and close to Slipway

Owner: Th. Madifushi Council





MALDIVES LAND AND SURVEY AUTHORITY

MINISTRY OF HOUSING AND INFRASTRUCTURE

Office (PABX): +(960) 3004300, Fax: +(960) 3004254

Email: survey@housing.gov.mv Web: www. surveyofmaldives.gov.mv,

Ameenee Magu, Maafannu, Male', 20392, Maldives.



CONTROL POINT DETAILS	Station Number PSM 0065	
Coordinate Information		
Geodetic	Grid	
WGS 84	UTM Zone 43	
Lat: 002° 21' 16.21"	E: 317040.1511	
Long: 073° 21' 16.68"	N: 260352.5894	
Ellp Height:	Orth Height: 0.911	

Island Name : Th. Madifushi Date: 26-Dec-2013

Monument description & method of survey:

- Concrete casted insitu to a 1ft pvc pipe length 1m buried with 8" above ground, 1.5m s/s rod driven to ground as the centre mark. Monument labelled with s/s plate stating the point ID.
- GNSS Static Survey post Processing.

General site condition & access:

- Near old Mosque adjacent to the Cemetery on the road 200mm under the ground

Owner: Th. Madifushi Council



